



#### Notice of a public meeting of

Cabinet

- To: Councillors Alexander (Chair), Crisp, Gunnell, Levene, Looker, Merrett, Simpson-Laing (Vice-Chair) and Williams
- Date: Tuesday, 30 April 2013
- **Time:** 5.30 pm
- Venue: The Snow Room Ground Floor, West Offices, Station Rise, York

# AGENDA

### Notice to Members - Calling In:

Members are reminded that, should they wish to call in any item on this agenda, notice must be given to Democracy Support Group by:

4:00 pm on Thursday 2 May 2013, if an item is called in after a decision has been taken.

Items called in will be considered by the Corporate and Scrutiny Management Committee.

### 1. Declarations of Interest

At this point, Members are asked to declare:

- any personal interests not included on the Register of Interests
- any prejudicial interests or
- any disclosable pecuniary interests

which they may have in respect of business on this agenda.

### 2. Public Participation

At this point in the meeting members of the public who have registered to speak can do so. The deadline for registering is **5.00pm** on **Monday 29 April 2013.** Members of the public can speak on agenda items or matters within the remit of the committee.

To register to speak please contact the Democracy Officer for the meeting, on the details at the foot of the agenda.

**3. City of York Local Plan Preferred Options** (Pages 3 - 62) To consider the Local Plan Preferred Options and Proposals Map (Annex A). The Local Plan Preferred Options is part of the development of the final Local Plan and Cabinet are asked to approve this document for the purposes of consultation.

A report on this issue will be considered in detail at the Local Plan Working Group meeting on 22<sup>nd</sup> April 2013 and recommendations of the working group will be provided to Cabinet to help inform any decisions taken.

[A copy of the draft minutes of the Local Plan Working Group meeting on 22 April 2013 together with an Annex of Direct Policy or Proposals Changes arising from these Minutes were republished with this agenda on Friday 26 April 2013.]

# 4. Urgent Business

Any other business which the Chair considers urgent under the Local Government Act 1972.

**Democracy Officer:** 

Name: Jill Pickering Contact details:

- Telephone (01904) 552061
- E-mail jill.pickering@york.gov.uk

For more information about any of the following please contact the Democratic Services Officer responsible for servicing this meeting:

- Registering to speak
- Business of the meeting
- Any special arrangements
- Copies of reports

Contact details are set out above.

# About City of York Council Meetings

#### Would you like to speak at this meeting?

If you would, you will need to:

- register by contacting the Democracy Officer (whose name and contact details can be found on the agenda for the meeting) no later than 5.00 pm on the last working day before the meeting;
- ensure that what you want to say speak relates to an item of business on the agenda or an issue which the committee has power to consider (speak to the Democracy Officer for advice on this);
- find out about the rules for public speaking from the Democracy Officer.

# A leaflet on public participation is available on the Council's website or from Democratic Services by telephoning York (01904) 551088

# Further information about what's being discussed at this meeting

All the reports which Members will be considering are available for viewing online on the Council's website. Alternatively, copies of individual reports or the full agenda are available from Democratic Services. Contact the Democracy Officer whose name and contact details are given on the agenda for the meeting. **Please note a small charge may be made for full copies of the agenda requested to cover administration costs.** 

#### **Access Arrangements**

We will make every effort to make the meeting accessible to you. The meeting will usually be held in a wheelchair accessible venue with an induction hearing loop. We can provide the agenda or reports in large print, electronically (computer disk or by email), in Braille or on audio tape. Some formats will take longer than others so please give as much notice as possible (at least 48 hours for Braille or audio tape).

If you have any further access requirements such as parking closeby or a sign language interpreter then please let us know. Contact the Democracy Officer whose name and contact details are given on the order of business for the meeting.

Every effort will also be made to make information available in another language, either by providing translated information or an interpreter providing sufficient advance notice is given. Telephone York (01904) 551550 for this service.

যদি যথেষ্ট আগে থেকে জানানো হয় তাহলে অন্য কোন ভাষাতে তথ্য জানানোর জন্য সব ধরণের চেষ্টা করা হবে, এর জন্য দরকার হলে তথ্য অনুবাদ করে দেয়া হবে অথবা একজন দোভাষী সরবরাহ করা হবে। টেলিফোন নম্বর (01904) 551 550 ।

Yeteri kadar önceden haber verilmesi koşuluyla, bilgilerin terümesini hazırlatmak ya da bir tercüman bulmak için mümkün olan herşey yapılacaktır. Tel: (01904) 551 550

我們竭力使提供的資訊備有不同語言版本,在有充足時間提前通知的情況下會安排筆譯或口譯服務。電話 (01904) 551 550。

اگر مناسب وقت سے اطلاع دی جاتی ہے توہم معلومات کا ترجمہ میا کرنے کی پوری کوش کریں گے۔ میلی فون 550 551 (01904)

Informacja może być dostępna w tłumaczeniu, jeśli dostaniemy zapotrzebowanie z wystarczającym wyprzedzeniem. Tel: (01904) 551 550

#### Holding the Cabinet to Account

The majority of councillors are not appointed to the Cabinet (39 out of 47). Any 3 non-Cabinet councillors can 'call-in' an item of business following a Cabinet meeting or publication of a Cabinet Member decision. A specially convened Corporate and Scrutiny Management Committee (CSMC) will then make its recommendations to the next scheduled Cabinet meeting, where a final decision on the 'called-in' business will be made.

#### **Scrutiny Committees**

The purpose of all scrutiny and ad-hoc scrutiny committees appointed by the Council is to:

- Monitor the performance and effectiveness of services;
- Review existing policies and assist in the development of new ones, as necessary; and
- Monitor best value continuous service improvement plans

#### Who Gets Agenda and Reports for our Meetings?

- Councillors get copies of all agenda and reports for the committees to which they are appointed by the Council;
- Relevant Council Officers get copies of relevant agenda and reports for the committees which they report to;
- York Explore Library and the Press receive copies of all public agenda/reports;
- All public agenda/reports can also be accessed online at other public libraries using this link <u>http://democracy.york.gov.uk/ieDocHome.aspx?bcr=1</u>

Page 3



## Cabinet

30<sup>th</sup> April 2013

Report of the Cabinet Member for Transport, Planning and Sustainability

# **City of York Local Plan Preferred Options**

# **Purpose of the Report**

- 1. The purpose of this report is to allow Members to consider the Local Plan Preferred Options and Proposals Map (Annex A).
- A report on this issue will be considered in detail at the Local Plan Working Group on 22<sup>nd</sup> April 2013. The recommendations of the working group will be provided to Cabinet to help inform any decisions taken.
- 3. The Local Plan is a written statement of the planning strategy and vision for the City of York, together with strategic policies and development management policies. The final draft Local Plan will be consulted on and submitted for public examination next year. 18/04/13
- 4. The report is also supported by the following Annexes:
  - Annex B: Summary of the Outcomes of Sustainability Appraisal / Strategic Environmental Impact Assessment
  - Annex C: Heritage Impact Appraisal
  - Annex D: Community Impact Assessment
- 5. Annexes B to D include information for Members to consider when making a judgement about the content of the Local Plan Preferred Options. They are available in the Members' Group Rooms, from the author of the report and on-line. Further supporting papers that explain the approach taken in the Local Plan Preferred Options will be published to support the document when it is approved for consultation.

# Background

### Strategic Context

- 6. A key objective of Government policy is to promote economic growth including in the construction sector. This is clear through documents such as the National Planning Policy Framework (NPPF) and other policy statements. As the third fastest growing city in the country, York has proven a remarkably resilient economy through the recession and is set to grow at a rate that outstrips both the regional and national averages over the next twenty years. It offers significant opportunities to meet the Government's public policy objectives. It is a key economic engine of the Leeds City Region and for the North Yorkshire Sub Area possessing a number of key sector strengths. These include: the healthcare and bioscience sectors, rail, environmental and biorenewable technologies, IT and digital companies, creative industries and financial and professional services.
- 7. The higher and further education institutions in the city consistently position the city at the top of the city league tables in proportion of high level skills, generating 20,000 higher education students and 8,000 further education students each year, and generating a turnover of about £320 million per annum. They play an important role both in terms of being major employers in their own right and providing a skilled labour pool of graduates to serve the city's science, technology and professional services industries.
- 8. The city is now one of the highest skilled cities in the UK and is the country's third fastest growing in population terms according to the Centre for Cities publication *Cities Outlook (2012)*. It was also classed as the most resilient in the UK in research undertaken during 2011 by Ekosgen, and is one of the UK's most attractive places to live and visit. In summary:
  - The city economy now supports 110,000 jobs;
  - York contributes £4bn of value to the national economy;
  - The city attracts 7 million visitors per year;
  - York tends to rank highly in various competitiveness indices for example 6th out of 64 UK Cities based on indicators in the Huggins UK competitiveness Index;
  - In York 29% of people are employed by the public sector (above average);

- It has lower than average enterprise and productivity which is 86% of the national average; and
- Economic growth forecasts are modest in the short term 0.75% GVA per annum by 2015 - but with the significant potential for much higher growth in the medium term to 2020 and longer term to 2030 according to recent forecasts by Oxford Economics.
- 9. The Economic and future success of York is intrinsically linked to maintaining the city's internationally recognised unique built and natural environment and meeting the housing and social needs of its residents. This interrelationship is reflected in the high level strategies produced for the city, providing the context for the Local Plan.

<u>The Strategy for York 2011-2025 and the City Action Plan – The</u> <u>Strategy for Growth 2011-2015</u>

10. The Strategy for York 2011-2025 sets out a long term vision for the city as set out below:

*York: A City Making History* Making our mark by:

- building confident, healthy and inclusive communities;
- being a leading environmentally-friendly city;
- being at the forefront of innovation with a diverse and thriving economy;
- being a world class centre for culture, education and learning for all; and
- celebrating our historic past and creating a successful and ambitious future.
- 11. Within this context the City Action Plan identifies three immediate priorities:
  - enabling growth;
  - creating the environment for growth; and
  - sharing growth.
- 12. The City Action Plan takes these and proposes a number of actions that partners will tackle together between now and 2015. The Local Plan has a key role to play in helping to deliver those actions that have spatial implications, including helping to:

- bring forward land for development and business accommodation;
- tackle transport congestion and address travel issues in, around and across York;
- enhance York's heritage and creative and cultural sectors and use them as a driver for economic growth; and
- create a housing supply that better meets York's needs.

# Delivering for the People of York: The Council Plan 2011-2015

- 13. *The Council Plan 2011-2015 (2011)* sets out council's priorities and a number of targets that the Council is committed to meeting in relation to each of the five priority areas. The priorities are to:
  - create jobs and grow the economy;
  - get York moving;
  - build strong communities;
  - protect vulnerable people; and
  - protect the environment.

# Reaching Further: York Economic Strategy 2011-2015

- 14. *Reaching Further: York Economic Strategy 2011-2015 (2012)* has been published jointly by City of York Council and York Economic Partnership. It recognises the difficulties recession has placed upon both households and firms in the city and recognises the need to develop a robust strategy for recovery and development.
- 15. The central economic vision is for the City of York to become a more enterprising and international city economy, renowned for opportunity and specifically to become:
  - a top 10 English city economy that delivers for business, people and the environment; and
  - internationally recognised as an 'innovation capital' a key centre for science, Research and Development and knowledge-based business.

### Climate Change Framework and Climate Change Action Plan

- 16. It is recognised however that growth and change must be achieved in a sustainable way. The Council's *Climate Change Framework and Climate Change Action Plan (2010)* sets out the overarching ambition of York to accelerate actions to reduce carbon emissions across the city. It illustrates the actions already on-going across York and highlights the key areas the city needs to begin to drive forward in order to eventually reach the ambitious targets of a 40% reduction in Carbon Dioxide (CO<sub>2</sub>) emissions by 2020 and the national *Climate Change Act (2008)* 80% reduction in CO<sub>2</sub> emissions by 2050.
- 17. Looking forward contextually, it will be important that the work on the Local Plan is linked to the imminent electoral commission boundary review.

# **City of York Local Plan**

- 18. The City of York LDF Core Strategy was submitted to the Secretary of State on 14<sup>th</sup> February 2012, just before the new NPPF was issued. Following an exploratory meeting with the Inspector on 23<sup>rd</sup> April 2012 the Director of City and Environmental Services wrote to the Inspector on 28<sup>th</sup> May 2012 to inform him of the decision to reluctantly recommend to Council the withdrawal of the Core Strategy. This course of action was approved by Council on 12<sup>th</sup> July 2012 and the City of York Core Strategy Examination has ceased. The key reasons were:
  - the LDF was overtaken by publication of the NPPF;
  - moving to a Local Plan would include site allocations, critical to supporting and delivering growth;
  - considering allocations would enable a clearer and practical focus on viability and deliverability; and
  - the approval of the Community Stadium required the reviewing of the retail evidence base/city centre policies.
- 19. Reflecting the Government's views of plan making and the movement away from a folder of development plan documents to a single plan in October 2012 Cabinet instructed Officers to begin work on an NPPF compliant Local Plan for York. The production of a Local Plan allows for the creation of a planning strategy that responds to relevant contemporary issues facing York, such as the city's ambitious growth agenda and defining a permanent Green Belt, alongside responding to those issues arising from the current position of the national economy.

- 20. Under the NPPF, published in March 2012, there is considerable pressure to get an adopted plan in place as soon as possible. Effectively failure to do so will leave the city vulnerable to having applications decided in line with the NPPF rather than locally determined policies. It is particularly important to clearly define a permanent Green Belt for York. Whilst York has had a draft Green Belt since 1950s this has remained in draft form. Currently the principle of York's Green Belt is set through the saved aspects of the Yorkshire and the Humber RSS but this effectively represents an interim position. Failure to address this issue again will leave the locally authority vulnerable through the development management process.
- 21. Using existing evidence base work and consultation undertaken as part of the LDF process as a starting point the Council are now working to an ambitious timetable for production of the new Local Plan for York as follows:
  - Preferred Options will be in the public domain in April 2013;
  - Publication stage in March 2014; and
  - Submission of the Local Plan for examination in summer 2014.
- 22. A Local Plan for York is expected to be in place by the beginning of 2015 and is likely to have a minimum 15 year lifespan in terms of housing and employment land but will provide Green Belt boundaries that will endure for at least 25 years.
- 23. In Autumn 2012 a comprehensive 6 week 'Call for Sites' was carried out, asking developers, landowners, agents and the public to submit land which they thought had potential for development over the next 15-20 years. These sites form the basis of the site selection process for the Local Plan.
- 24. In October 2012 a series of visioning workshops were held which included renowned speakers Mike Childs (Head of Policy, Research and Science at Friends of the Earth); John Hocking (Executive Director of the Joseph Rowntree Housing Trust); and Stephen Joseph (Chief Executive for Campaign for Better Transport). The workshops included key stakeholders and were focussed around the City of York Council Plan Themes for 2011-2015.

# Local Plan Content

25. The Local Plan will be the development plan for York over the 15 year period from 2015-2030. It includes a vision for the future development of the city and a spatial strategy and covers both strategic policies and allocations, alongside detailed development management policies.

#### Spatial Vision and Outcomes

26. The Local Plan's Vision and Outcomes has been prepared in the context described in paragraphs 6 -17 above and responds to the spatial components of the Strategy for York, the Council Plan and the Economic Strategy. It also addresses other planning issues, challenges and opportunities facing York and public consultation, (including that previously undertaken on the LDF). In summary the vision states:

'In the City of York area over the next fifteen years the Local Plan will deliver sustainable patterns and forms of development. These will support the delivery of the city's economic and social ambitions, whilst conserving and enhancing its unique historic and natural environmental assets.

The plan will ensure that the vision and outcomes are delivered in a way that recognises the challenges of climate change, protects residents from environmental impacts and promotes social inclusivity.'

#### **Spatial Strategy**

- 27. The Spatial Strategy responds to all of the main priorities identified in the Vision and Outcomes and is driven by the need to achieve economic and housing growth whilst identifying the key principles that will shape the future development of the city, these are the key principles that underpin the selection of sites. In summary these include:
  - the protection of York's heritage;
  - the protection of environmental assets;
  - ensuring flood risk is appropriately managed; and
  - ensuring accessibility to sustainable modes of transport and a range of services.

- 29. The key role of the Spatial Strategy is to identify the spatial distribution of development for York and set out development principles for the key strategic sites. The Spatial Strategy goes on to identify the role of York's Green Belt and identify sites as safeguarded land for longer term development consideration.
- 30. The Spatial Strategy directly relates to the sections of the Plan covering the priorities of *Create Jobs and Grow the Economy* and *Build Strong Communities* in that it sets out the spatial approach to employment and housing growth.

#### Employment Growth

- 31. The technical work carried out by EKOSGEN and Oxford Economic Forecasting (OEF) produced a series of employment projections for York for the period 2012 to 2030 as part of the York Economic and Retail Visioning Work. Three scenarios were provided in order to give an indication of the scale of change involved under different circumstances.
  - **The baseline scenario** this involves OEF's assessment of global and national changes in the economy, applied to the York level;
  - Scenario 1 this is a sensitivity test to the baseline based on a higher level of migration, accompanied by a faster UK recovery from the current economic downturn; and
  - Scenario 2 this represents a 'policy-on' scenario based on faster growth in the following sectors for York: advanced manufacturing, science and research, financial and professional services, and tourism and leisure.
- 32. Scenario 2 reflects the Council's ambitions as set out in the York Economic Strategy which is reflected in the Local Plan Vision. It is also felt to be the most realistic in terms of national economic performance. This option has therefore been advocated as the preferred strategy for the lifetime of this Plan. This equates to approximately 16,000 additional jobs between 2012 and 2030. Table 1 translates the projected employment growth into floorspace requirements for the plan period.

# Page 11

Use Type	Description	Floorspace requirement (Sq. m)	Commitments	Target (Sq. m)
B1a	Office	44,626	-2, 052	46, 678
B1b, B1c, B2, B8	R&D, Light Industrial, Storage and Distribution	89, 180	1, 342	87, 838
Total		133, 806		134, 515
A1	Retail	69, 504	28,725	40,779
D1/C2	Health and Social Care/Residential Care Homes	67, 285	7, 141	60, 144
D2	Leisure	27,007	-	27,007
C1	Hotel	4, 500	23,000	-18, 800
A2	Financial & Professional	22,035	-	22,035
A3-A5	Food & Drink	4, 131	1, 855	2, 276
D1	Arts, Entertainment and Recreation	12, 153	-	12, 153
Total		206, 615	60,721	164, 394

#### Housing Need

- 33. Currently, the *North Yorkshire Strategic Housing Market Assessment* (2011) (NYSHMA) indicates that the actual need for affordable housing in the city outstrips the total supply coming forward each year.
- 34. The housing needs assessment in the NYSHMA indicates that York will be required to provide for a net annual affordable housing need of approximately 790 dwellings per annum over the next five years (2011 – 2016) in order to clear the existing waiting list backlog and meet future arising need. At September 2012 there were over 4,600 households registered for social housing in York. The NYSHMA demonstrates that there is affordable housing need in all markets areas within the city – Central York, Suburban York and York Villages, with the largest need in Suburban York.
- 35. Technical work carried out by Arup has reviewed the range of evidence on household and population projections. In their review they conclude that the baseline demographic trend-based position for York would mean an average of around 850 dwellings per annum throughout the plan period. An annual average household growth of 850 dwellings per

annum would equate to a population increase of approximately 31,000 people over the Plan period (based on an average household size of 2.11 persons per household).

- 36. Arup then assessed this trend-based position against a range of related issues including employment growth and its implications for housing growth, the objective of reducing in-commuting and the provision of affordable housing. They recommend three further options for consideration:
  - 1,090 dwellings per annum this would be commensurate with the level of employment growth forecast in the Plan period and represents an integrated approach to housing and employment growth. This would equate to a population growth of approx 40,000 people over the Plan period;
  - 1,500 dwellings per annum this would provide a significant boost to meeting the newly arising affordable housing need over the lifetime of the Plan. This would equate to a population growth of approx 47,500 people over the Plan period; and
  - 2,060 dwellings per annum this would provide a significant boost to meeting both the newly arising affordable need and the existing backlog. This would equate to a population growth of approx 76,000 people over the Plan period.
- 37. An important part of the Plan's Vision is to ensure sustainable growth patterns. It is therefore considered that economic and housing growth should be linked. In addition the Vision seeks to maximise the delivery of affordable housing through the planning process provided that the viability of schemes is not compromised. To achieve these objectives the proposed housing target for the Local Plan is between 1090 1250 housing per annum up to 2030. The higher figure representing the overall supply of land providing an appropriate buffer over the minimum figure.

#### Identification of Future Sites

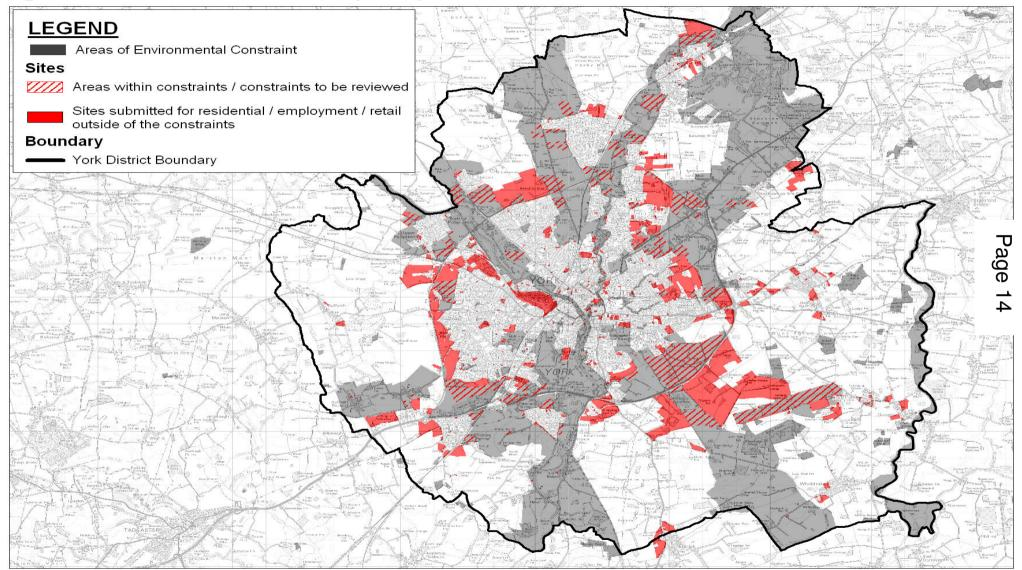
38. As highlighted, in Autumn 2012 the Council undertook a 'Call for Sites' exercise; the sites generated through this process along with other sites of which the Council was aware of are shown in Figure 1. The Local Plan Spatial Strategy is described in summary in paragraphs 27 – 30 of this report and in detail in Section 5 of Annex A. A methodology for site assessment was developed based on this strategy. It aimed to ensure

that through the site selection process the following was achieved by the Local Plan for York:

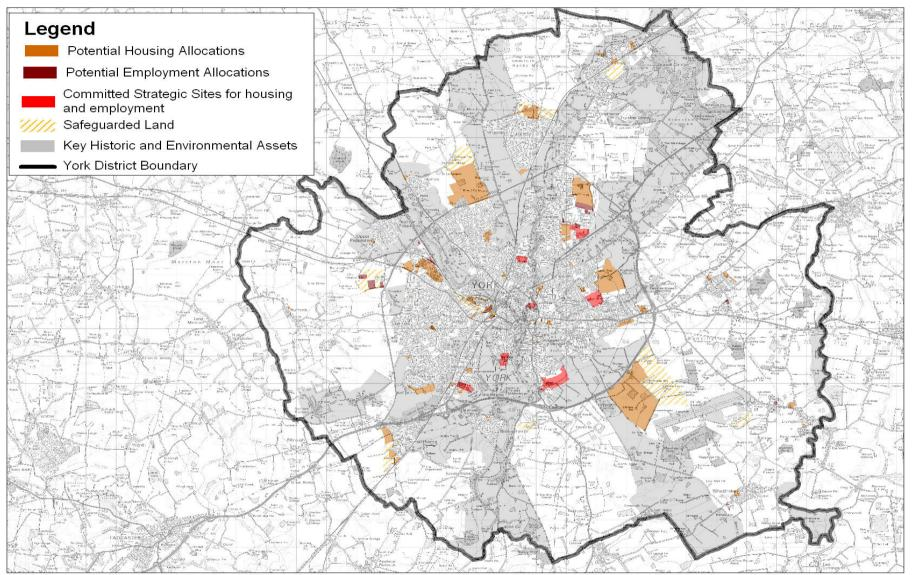
- The City's unique heritage is protected the involved effectively ruling out sites deemed to be in areas important to the historic character and setting of York, such as, land forming 'Green Wedges' around the historic Strays and river corridors, areas preventing coalescence of villages between themselves and to the main urban area; and areas that retain the rural setting of the city providing views of key landmarks such as the Minster.
- The protection of environmental assets The protection and management of York's Green Infrastructure is considered central to managing any future growth, whether it is publicly or privately owned, statutory or non statutory, identified for its nature conservation or recreational value. Any sites affecting such areas were ruled out of consideration to completely protect environmental assets.
- Flood risk is appropriately managed The geography of the city and its surroundings are such that there are significant areas at risk of flooding. Areas that are considered at high risk of flooding where ruled out.
- Achieving accessibility to sustainable modes of transport and a range of services – York is a compact city with generally good public transport services. The relationship of potential sites to this network and ensuring that future sites are in proximity to basic service was a key factor in site selection. Although it was acknowledged that sites over a certain size would be big enough to create their own services and public transport.

The outcome of this process was the identification of the sites highlighted in Figure 2 and described in more detail from paragraph 38 onwards.

#### Figure 1 All sites considered for development potential



#### **Figure 2 Potential Housing and Employment Allocations**



### Potential Sites for Employment

- 39. To meet the levels of economic growth highlighted, within the context of the spatial strategy, the Local Plan identifies the following employment locations as priority areas for development and infrastructure funding to support growth in key economic sectors.
  - York City Centre: the priority will be retail, office, tourism, recreation & leisure, and other commercial development which benefit from an accessible location.
  - York Central: the priority will be office.
  - Monk Cross: the priority will be retail and office.
  - Northminster Business Park: the priority will be Research & Development (R&D), light industrial, storage and distribution
  - York Business Park: the priority will be R&D, light industrial, storage and distribution
  - Naburn Designer Outlet: the priority will be leisure.
  - **Clifton Moor:** the priority will be redevelopment opportunities for office, R&D, light industrial, storage and distribution.
- 40. The economic role of York's higher and further education institutions are recognised both in terms of direct employment and through facilitating growth in the research & development (Science City Sector). This includes up to 25ha of land identified as a part of the planning consent for the University of York Heslington East Campus.
- 41. In terms of sites provision for employment development during the period 2015–2030 is set out in tables 2 and 3 below.

Office (B1a) Site Name/Local Plan Allocation	Site Size m <sup>2</sup>
Reference	
York Central ST5:	80,000 m <sup>2</sup>
Monks Cross ST18	100,000 m <sup>2</sup>
York City Centre: E1 Hungate	12,000 m <sup>2</sup>
Monks Cross: E2 Land North of	3,000 m <sup>2</sup>
Monks Cross Drive	
Terrys ST16	22,250 m <sup>2</sup>

#### **Table 2: Employment Sites in Strategic Locations**

#### R&D, light industrial, storage and distribution (B1b/B1c/B2/B8)

22.222
60,000 m <sup>2</sup>
3,300 m <sup>2</sup>
10,150 m <sup>2</sup>
,
820 m <sup>2</sup>
25.000 2
25,000 m <sup>2</sup>
12,000 m <sup>2</sup>

42. The land identified at York Central and Monk Cross will provide a sufficient supply and qualitative choice of B1a (Office) for the proposed minimum duration of the Green Belt (year 2040).

# Table 3: Employment Sites in Non Strategic LocationsOffice (B1a)

Site Name/Local Plan Allocation	Site Size m <sup>2</sup>
Reference	
Ford Garage, Jockey Lane E3	13,300 m <sup>2</sup>
R&D, light industrial, storage and	distribution (B1b/B1c/B2/B8)
Land at Layerthorpe E4	900 m <sup>2</sup>
Sites at James Street E5	900 m <sup>2</sup>
Common Lane, Dunnington E6	3,600 m <sup>2</sup>
Wheldrake Industrial Estate E7	2,050 m <sup>2</sup>
Wheldrake Industrial Estate E8	1,800 m <sup>2</sup>
Elvington Industrial Estate E9	3,980 m <sup>2</sup>

Chessingham Park, Dunnington E10	950 m <sup>2</sup>
Annamine Nurseries, Jockey E11	4,150 m <sup>2</sup>

- 43. The provision for economic growth in the health & social care (C2/D1) sectors will be met as follows:
  - any necessary expansion of York District Hospital on its existing site;
  - new or expanded existing health centres and clinics to be provided in conjunction with Strategic Sites comprising an element of housing;
  - new treatment / diagnostic centres to be provided on sites identified for B use classes subject to the adequate demonstration of need; and
  - the provision for residential care homes (C2) on proposed housing allocations subject to the adequate demonstration of need.

#### Potential Sites for Housing

- 44. The Local Plan will provide sufficient land for housing development over the 15 year period from 2015 to 2030.
- 45. The supply of housing sites includes sites which are either under construction or have unimplemented planning permissions (consents). As at 1<sup>st</sup> October 2012 net remaining planning permissions either unimplemented or part complete amounted to 3,231 additional homes. These are highlighted in Table 4 below.

# Table 4: Sites with consent or under construction (as at 1<sup>st</sup> October2012)

Туре	Net Remaining Dwellings	
Changes of Use/Conversions		187
Sites less than 0.2ha		172
Sites between 0.2ha and 4.99ha		799
Sites 5ha+		
York College		189
Derwenthorpe		474
Germany Beck		700
Terry's		395
Nestle South		315
Total Net Outstanding Consents		3231

46. When considered against the target identified of 21,936 dwellings, we would be required to find sufficient land for a further 18,705. Potential sites have been identified to meet this requirement which accord with the Spatial Strategy and these are set out in Table 5 below.

Location	Local Plan Allocation Reference	Site Name	Site size (ha)	Estimated Yield (no. Dwellings)	Estimated Phasing
	ST1	British Sugar / Manor School	35.65	998	Lifetime of the Plan (Years 1 – 15)
	ST2	Former Civil Service Sports Ground, Millfield Lane	11.0	308	Short to medium term (Years 1-10)
	ST3	The Grainstores, Water Lane	7.73	216	Short (Years 1-5)
York Main Urban Area	ST4	Land adj. Hull Road & Grimston Bar	7.54	211	Short to medium term (Years 1-10)
	ST5	York Central	7.30	438	Medium to Long Term (Years 6-15)
	ST6	Land East of Grimston Bar	5.5	154	Short to Medium Term (Years 1-10)
	ST17	Redesignation of commercial land (excl. Ancillary retail) at Nestle South to residential	N/A	130	Short to Medium Term (Years 1-10)
	H1	Former gas works, 24 Heworth Green	3.33	240	Medium Term (Years 6-10)
	H2	Sites by racecourse, Tadcaster Road	2.88	115	Medium Term (Years 6-10)
	H3	Burnholme School (existing building footprint)	2.7	108	Short to Medium Term (Years 1-10)
	H4	St Josephs Monastery	2.62	141	Short Term (Years 1-5)
	H5	Lowfield School (existing building	2.24	72	Short Term (years 1-5)

#### **Table 5: Potential Housing Sites**

		footprint)			
	H6	Land RO Wilberforce Home, Tadcaster Rd	2.04	65	Short to Medium Term (Years
	H7	Bootham Crescent	1.72	69	1-10) Short to Medium Term (Years
_	H8	Askham Bar Park and Ride	1.57	50	1-10) Short Term (Years 1-5)
	H9	Land off Askham Lane	1.3	42	Short to Medium Term (Years 1-10)
	H10	Barbican Centre (remaining land)	0.78	56	Short to Medium Term (Years 1-10)
	H11	Land at Frederick House, Fulford Road	0.78	33	Short to Medium Term (Years 1-10)
	H12	Land RO Stockton Lane/ Greenfield Park Drive	0.77	33	Short Term (Years 1-5)
	H13	Our Lady's Primary School (existing building footprint)	0.68	29	Short Term (Years 1-5)
-	H14	32 Lawrence Street	0.55	42	Short Term (Years 1-5)
-	H15	Beckfield Lane Depot	0.49	18	Short Term (Years 1-5)
	H16	Sessions, Huntington Road	0.47	17	Short Term (Years 1-5)
	H17	Burnholme WMC	0.43	19	Short Term (Years 1-5)
	H18	Land off Woodland Chase, Clifton Moor	0.4	14	Short Term (Years 1-5)
	H19	Land at Mill Mount	0.36	16	Short to Medium Term (Years 1-10)
	H20	Oakhaven EPH	0.33	15	Short to Medium Term (Years 1-10)

	H21	Woolnough House EPH	0.29	11	Short to Medium Term (Years 1-10)
	H22	Heworth Lighthouse	0.29	13	Short to Medium Term (Years 1-10)
	H23	Grove House EPH	0.25	11	Short to Medium Term (Years 1-10)
	H24	Former Bristow's Garage, Fulford Road	0.22	10	Short Term (Years 1-5)
	H25	Heworth Green North (remaining land)	0.22	20	Short to Medium Term (Years 1-10)
	Main Urban A		102.42	3714	N/A
Location	Local Plan Allocation Reference	Site Name	Site size (ha)	Estimated Yield (no. Dwellings)	Estimated Phasing
	ST7	Land to East of Metcalfe Lane	60	1800	Lifetime of the Plan
Extension	ST8	Land North of Monks Cross	52.3	1569	Lifetime of the Plan
to urban area	ST10	Land at Moor Lane, Woodthorpe	17.02	511	Lifetime of the Plan
	ST11	Land at New Lane, Huntington	13.7	411	Lifetime of the Plan
	ST14	Land to North of Clifton Moor	134	4020	Lifetime of the Plan
	sion to urbai	,	277.02	8311	N/A
Location	Local Plan Allocation Reference	Site Name	Site size (ha)	Estimated Yield (no. Dwellings)	Phasing
	ST9	Land North of Haxby	24.89	747	Lifetime of the Plan
	ST12	Land at Manor Heath Road, Copmanthorpe	14.75	354	Short to Medium Term (Years 1-10)
	ST13	Land at Moor Lane, Copmanthorpe	5.50	115	Short to Medium Term (Years 1-10)
	H26	Land at Dauby Lane, Elvington	4.05	97	Short to Medium

					Term (Years
Village/rural (incl. Village expansion)	H27	Land at the Brecks, Strensall	3.90	82	1-10) Short to Medium Term (Years 1-10)
	H28	Land to the North of North Lane, Wheldrake	3.15	75	Short to Medium Term (Years 1-10)
	H29	Land at Moor Lane, Copmanthorpe	2.65	64	Short to Medium Term (Years 1-10)
	H30	Land to the South of Strensall Village	2.53	61	Short to Medium Term (Years 1-10)
	H31	Eastfield Lane, Dunnington	2.51	60	Short to Medium Term (Years 1-10)
	H32	The Tannery, Strensall	2.22	53	Short Term (Years 1-5)
	H33	Water Tower Land, Dunnington	1.80	43	Short to Medium Term (Years 1-10)
	H34	Land North of Church Lane, Skelton	1.74	42	Short to Medium Term (Years 1-10)
	H35	Land at Intake Lane, Dunnington	1.59	38	Short to Medium Term (Years 1-10)
	H36	Land at Blairgowerie House, Upper Poppleton	1.50	36	Short to Medium Term (Years 1-10)
	H37	Land at Greystone Court, Haxby	1.40	34	Short Term (Years 1-5)
	H38	Land RO Rufforth Primary School, Rufforth	0.99	24	Short to Medium Term (Years 1-10)
	H39	North of Church Lane, Elvington	0.92	25	Short to Medium Term (Years 1-10)

	H40	West Fields, Copmanthorpe	0.82	22	Long Term (Years 11- 15)
	H41	Land adj. 26 & 38 Church Lane, Bishopthorpe	0.55	15	Short to Medium Term (Years 1-10)
	H42	Builder Yard, Church Lane, Bishopthorpe	0.33	9	Short to Medium Term (Years 1-10)
	H43	Manor Farm Yard, Copmanthorpe	0.25	7	Medium to Long Term (Years 6-15)
	H44	R/O Surgery & 2a/2b Petercroft Lane, Dunnington	0.23	6	Medium to Long Term (Years 6-15)
	H45	Land adj. 131 Long Ridge Lane, Nether Poppleton	0.20	5	Medium to Long Term (Years 6-15)
Total			78.48	2014	N/A
Location	Local Plan Allocation Reference	Site Name	Site size (ha)	Estimated Yield	Phasing
	ST15	Holme Hill New Settlement	186	5580 (this includes the 900 that will be post 2030)	remainder to be built out post 2030)
Total (New S	Settlements)		186	5580	N/A

47. The portfolio of development sites identified for housing are both Brownfield and Greenfield. All deliverable Brownfield sites have been identified through the site selection process effectively exhausting this supply. The level of Brownfield sites would clearly be inadequate in terms of the proposed levels of housing growth. It is important that a trajectory of deliverable sites can be established to enable the Local Plan to progress successfully through the Examination process.

### Safeguarded Land

- 48. The Local Plan will define the extent of and boundaries for the York Green Belt. To give the Green Belt the permanence it requires that these boundaries will need to endure beyond the end date of the Plan. We have taken this to mean at least 10 years beyond the life of the plan i.e. to around 2040. Because of the development pressures that York needs to manage the Local Plan identifies land which will be excluded from the Green Belt and held in reserve to be considered for development at a future review of the Plan. Such land is referred to as land safeguarded for longer term development needs. The NPPF includes policy to identify and safeguard such land (paragraphs 83 and 85). This policy makes clear that the safeguarded land can only be considered for development through a review of the Plan and depending on the circumstances at the time of review may not then actually be needed for development.
- 49. The Local Plan has identified land to be held in reserve to meet the longer term needs for housing and associated community services and for some employment. Such land has to be excluded from the Green Belt in exceptional circumstances which requires there to be clear evidence of a need and the absence of any reasonable alternative sites to those excluded from the Green Belt. We believe that the evidence justifies this approach.
- 50. To identify the amount of safeguarded land required requires some forecasting of the longer term needs for the uses referred to above. In the case of housing we have projected forward the requirement in the Plan i.e. a continuation of the policy approach proposed for the plan period. The extrapolation that we have used leads to a target of just over 270ha having allowed for large housing sites in the plan that will not be completely developed during the plan period and for a continuing supply of very small sites coming from within the urban area.
- 51. Identifying the amount of land required beyond the plan period to support the economic ambition of the city is not an exact science. However it is clear that the growing population of the city will need jobs and there will be limited opportunities to find suitable land within the built up area for B1 B2 and B8 type employment uses. We have used a combination of this extrapolation and identifying where established employment sites can be extended to allow for their expansion should the plan review determine that this is necessary. This combination gives a figure of 71 ha of safeguarded land that could be used for employment purposes

- 52. To identify the specific areas of land to be safeguarded we have applied a consistent methodology to be used for choosing the sites allocated for development in the plan, effectively the application of the following key principles:
  - the protection of York's heritage;
  - the protection of environmental assets; and
  - ensuring flood risk is appropriately managed;
- 53. The secondary constraints e.g. public transport accessibility were not applied as these may well change over the life of the plan and would be applied at plan review should the site be required to be considered for development at that time.
- 54. Finally in considering the attributes of safeguarded land we decided that in order to provide some flexibility at the time the sites are required to be considered for development a small number of quite extensive tracts of land have been identified which could be brought forward either in part or as a whole should they be required for development at the time of Plan review.
- 55. The following sites have been identified as land to be safeguarded for longer term development needs:

<ul> <li>SF1 Land south of Strensall Village</li> </ul>	29 ha
<ul> <li>SF2 Land north of Clifton Moor</li> </ul>	72 ha
<ul> <li>SF3 Land at Holme Hill</li> </ul>	174 ha
<ul> <li>SF4 Land north of Haxby</li> </ul>	29 ha
<ul> <li>SF5 Land to west of Copmanthorpe</li> </ul>	22 ha
• SF6 South of Airfield Business Park, Elvington	15 ha
<ul> <li>SF7 Land adjacent to Designer Outlet</li> </ul>	16 ha
<ul> <li>SF 8 Land at Northminster Business Park</li> </ul>	40 ha

# **Draft Green Belt**

010 0. 20101 01 10110 pro									
	Number	Number of	Additional						
	of	Hectares	Loss of Draft						
	Hectares	identified in	Green Belt.						
		LDF Core							
		Strategy							
Draft Green Belt – Approx 22,400 Ha									
Housing/Employment	588ha	185ha	1.8% Approx						

56. Table 6 above identifies the amount of land currently included within the draft Green Belt proposed to meet the city's development needs for the life time of the plan (2030). It then compares this to the amount of land potentially identified through the LDF Core Strategy. The draft Local Plan Preferred Options also identifies a further 397ha of safeguarded land to be excluded from the draft greenbelt equating to 1.8%.

#### **Draft Policies**

57. The following paragraphs summarise the policy areas covered by the thematic sections of the Plan.

#### Create Jobs and Grow the Economy

- 58. The Plan will support sustainable economic growth to improve prosperity whilst respecting the City's unique built and natural environment. The Economy and Retail sections identify suitable areas and allocate sites for economic growth. As well as identifying general and specific locations for development, the sections highlight the types of employment and retail that are best suited to these locations. In addition policies are included to protect loss of employment land to other uses and maintain residential amenity.
- 59. The critical role of the City Centre as the economic, social and cultural heart of York is recognised in the plan. Its historic core is internationally recognisable and one of the most revered places in the country with layers of heritage in its complex mosaic of buildings, streets and public spaces. The City Centre is vital to character and future success of the wider city. Its special qualities and distinctiveness will be conserved whilst helping to achieve economic and social aspirations of the Plan. During the Plan period the City Centre will be the principal location in the

City of York area for the delivery of economic growth in the tourism, leisure and cultural sectors. It will account for the majority of the employment growth identified in these sectors.

#### **Build Strong Communities**

- 60. The Plan identifies viable and deliverable housing sites with good access to services and public transport to meet the needs of York's population. The Housing section allocates sites for housing development to meet the identified need.
- 61. Housing policies consider the density of new housing developments and type and mix of housing, including affordable housing, gypsy and traveller sites and houses in multiple occupation.
- 62. The Plan recognises that in order to build and support strong communities, the appropriate facilities and educational establishments need to be accessible. The Community Facilities chapter highlights the criterion that needs to be applied to establish good access to sports facilities, childcare provision and healthcare facilities. The education, training and university sections recognise the Plan's role in facilitating the appropriate level and location of education provision in York, in some cases, this supports the expansion of existing establishments in the form of new allocations.

#### Get York Moving

- 63. The Plan promotes sustainable modes of transport whilst delivering transport infrastructure necessary to enable the city to grow. The Transport section recognises that the location and layout of development is important in ensuring sustainable access for pedestrians, cyclist and public transport users. It sets out the principles for changing travel behavior to reduce the number of car trips associated with new development. It also puts forward policies to improve York's physical environment. Key transport infrastructure needed over the lifetime of the plan are identified, this includes strategic public transport improvements, strategic highway network capacity improvements and strategic cycle and pedestrian network links and improvements.
- 64. The transport improvements sought, supported or expected to be delivered within the Plan will require considerable investment. The Council will work with other agencies and organisations, including developers, to secure the investment required to realise all the

improvements to minimise the traffic impacts of York's ambition for growth.

#### Protect the Environment

- 65. The Plan will protect and enhance York's heritage by ensuring new development is of the highest quality standards in urban design and public realm. The Green Infrastructure chapter recognises the need to protect and enhance York's biodiversity, open space and green corridors whilst promoting accessibility to encourage opportunities for sport and recreation, and restore and recreate sites of priority species and habitats. The Plan will protect and preserve York's setting and special character by ensuring that inappropriate development is not permitted in the Green Belt helping to maintain a sense of openness around key routes and viewpoints.
- 66. The Plan will safeguard the city's natural resources and ensure environmental protection. Flood risk will be reduced by ensuring that new development is not subject to nor contributes to flooding. The Climate Change chapter will ensure that sustainable design techniques are incorporated into new developments and maximize the generation and use of low carbon/renewable energy resources to reduce York's carbon footprint and help adapt and mitigate against climate change. Air quality will be improved and other environmental nuisances limited.
- 67. The importance of reducing waste levels through the reducing, reusing and recycling hierarchy, and identifying the approach to provision of appropriate sites for dealing with waste is addressed in the Local Plan. The need to safeguard natural mineral resources and maximize the production and use of secondary aggregates is also recognised.
- 68. It has recently been agreed that City of York Council will prepare a Joint Minerals and Waste Plan with North Yorkshire County Council and North York Moors National Park. This Joint Plan will support the strategic policies contained in the York Local Plan by providing an up to date evidence base and specific site allocations for waste management facilities and minerals operations in order to meet the City's demand.

#### **Transport Impact**

69. Preliminary transport modelling work undertaken using the City of York's strategic transport model (STM) predicts that the number of trips undertaken on the highway network overall could increase by

approximately 2.5% per year, on average, over the Local Plan period and is higher than predicted in national transport models, reflecting York's ambition for growth.

- 70. This level of traffic growth could lead to significant delays being experienced on the radial routes into York, the outer ring road (A64 and A1237) and all routes within the outer ring road, This takes into account improvements and schemes that already committed or currently programmed.
- 71. To reduce the traffic generated by new development and to provide more sustainable transport solutions for movements to, within and around York, the council will work with developers and other organisations to deliver higher levels of investment in transport infrastructure and services, over and above that which is committed or currently programmed either in the plan or to access development or to mitigate the direct impacts of development. This will include investment in new routes, route enhancements, public transport and more active forms of travel (walking and cycling).
- 72. Strong emphasis will be placed on providing improvements to public transport and more active forms of transport, particularly as access to these forms of transport were key considerations in determining the accessibility of sites for their allocation within the plan. However it is also acknowledged that major enhancements to the highway network (e.g. the A1237) will also be necessary.
- 73. The initial transport modelling work will be refined and the outputs used to inform how the plan addresses transport impacts as the plan progresses from this 'Preferred Options' stage to its 'Submission' stage.

### Sustainability Appraisal

74. When producing Local Plans authorities are required to consider, at each stage of production, the impacts their proposals are likely to have on sustainable development. This is done through undertaking a sustainability appraisal of the document concerned. The outputs from the Sustainability Appraisal (SA) are provided as Annex B for Members to consider along side the draft Local Plan Preferred Options document.

### Heritage Impact Appraisal

- 75. In order to develop a sound basis for informed decision making, a Heritage Impact Appraisal has been undertaken. The purpose of this Heritage Impact Appraisal is to assess whether the strategic sites and polices of the City of York Local Plan Preferred Options and Alternatives will conserve or enhance the special characteristics of the city. The Heritage Topic Paper (April 2013) considers existing evidence relating to the City of York's historic environment and how the evidence is translated into the Council's understanding of the city's special qualities and its complex 2000 year history. This evidence and understanding has then been used to identify six principle characteristics of the historic environment that help define the special qualities of York, providing a detailed explanation of each characteristic.
- 76. The historic and natural environment policy framework for the city is established by the Heritage Topic Paper and the six principle characteristics identified within in it, alongside the design and historic environment policies within the City of York Local Plan Preferred Options. These form the basis of the Heritage Impact Assessment which is provided as Annex C.

# Duty to Co-operate

- 77. The Localism Act requires that local planning authorities demonstrate co-operation in plan making with adjoining or nearby authorities and other organisations in relation to cross boundary issues. Section 110 of the Localism Act transposes the Duty to Co-operate into the Planning and Compulsory Purchase Act 2004 and introduces Section 33a, which sets out a Duty to Co-operate in relation to the planning of sustainable development ('the Duty'). The Duty applies to all local planning authorities, county councils and 'prescribed bodies' and requires that they must co-operate with each other in maximising the effectiveness with which development plan documents are prepared. Further detail on how the provisions of the Act should be implemented is provided within the NPPF. The NPPF states that Local Planning Authorities are expected to demonstrate evidence of having effectively cooperated to plan for issues with cross boundary impacts when Local Plans are submitted for examination.
- 78. With regard to the Leeds City Region (LCR), the City of York is represented at member level on the LCR Local Authority Joint Committee (Leader) and the Transport Panel (Cabinet Member). It is

also represented, at officer level, on the Heads of Planning Group and the LCR Connectivity Partnership. With regard to North Yorkshire the City of York is represented on the Local Government North Yorkshire and York (LGNYY) Leaders' Board and currently chairs (Cabinet Member) the LGNYY Spatial Planning and Transport Board (SPTB).

79. It is proposed that reports be prepared as appropriate to these groups outlining the approach taken in the Preferred Options and Alternatives Local Plan and highlighting and analysing cross boundary issues.

# Consultation

- 80. The preparation of the Local Plan follows on from the previous LDF process. The Local Plan Preferred Options document draws from the responses that were received during earlier consultations on the Core Strategy and other LDF documents. If Members approve the draft Local Plan, the document will be subject to an eight week city wide consultation period beginning in May / June 2013. Consultation will be carried out in conformity with the Councils adopted Statement of Community Involvement.
- 81. Comments received as part of the consultation will then be considered by officers and used to inform the production of the submission draft, which will be reported to Members for consideration prior to publication for consultation early in 2014.

# Options

82. Officers request that Members consider the following options relating to the Local Plan Preferred Options document:

**Option 1:** That Cabinet, subject to identified amendments, approve the document attached as Annex A, along with supporting information for public consultation.

**Option 2:** That the Cabinet request that officers make changes to the document and produce a further report and draft for consideration.

### **Analysis of Options**

83. National guidance currently indicates that for a plan to be 'sound' it must be 'justified'. This means a plan must be founded on a robust and credible evidence base. It also highlights the importance of undertaking and reflecting public consultation and indicates that a plan must be 'effective' i.e. 'deliverable' and 'flexible'.

- 84. A significant amount of technical evidence base work across many policy areas was undertaken as part of the LDF process. Further work has been undertaken to adapt this to reflect the contemporary national and local position. It is considered that the proposed document reflect the NPPF and the Council's contemporary objectives and policies.
- 85. In addition in producing the draft plan consideration has been given to previous stages of consultation on the LDF. This has been supplemented by the visioning workshops held in Autumn 2012. Although clearly future drafts of the Plan will need to reflect consultation undertaken on this document.
- 86. Finally, it should be noted that the final draft Local Plan will not be consulted on and submitted for public examination until next year. The Local Plan Preferred Options draft is part of the development of the final Local Plan and there will be opportunities to consider comments and reflect in policy development. In addition there will also be opportunities to do further technical work and consider any legal and regulatory issues. Option 1 is therefore recommended as the most appropriate way forward.

#### **Corporate Priorities**

- 87. The option outlined above accords with the following priorities from the Council Plan:
  - Create jobs and grow the economy
  - Get York moving
  - Build strong communities
  - Protect the environment

#### Implications

- 88. The following implications have been assessed.
  - **Financial** Work on the Local Plan is funded through the Local Plan Reserve.

- Human Resources (HR) The production of a Local Plan and associated evidence base requires the continued implementation of a comprehensive work programme that will predominantly, although not exclusively, need to be resourced within CES.
- Equalities An assessment has been undertaken and will continue to do during the life time of the plan.
- Legal The Local Plan has been produced in a way that reflects strategy and regulatory requirements
- Crime and Disorder None
- Information Technology (IT) None
- Property None
- Other None

# **Risk Management**

- 89. In compliance with the Council's risk management strategy, the main risks in producing a Local Plan for the City of York are:
  - The potential damage to the Council's image and reputation if a development plan is not adopted in an appropriate timeframe.
  - Risks arising from failure to comply with the laws and regulations relating to Planning and the SA and Strategic Environmental Assessment processes and not exercising local control of developments.
  - Risk associated with hindering the delivery of key projects for the Council and key stakeholders.
  - Financial risk associated with the Council's ability to utilize planning gain and deliver strategic infrastructure.
- 90. Measured in terms of impact and likelihood, the risk associated with this report have been assessed as requiring frequent monitoring.

### Recommendations

91. It is recommended that Members:

(i) subject to identified amendments, approve the document attached as Annex A, along with supporting information for public consultation.

Reason: So that an NPPF compliant Local Plan can be progressed.

(ii) delegate to the Director of CES in consultation with the Cabinet Member the making of any incidental changes to the draft document that are necessary as a result of the recommendations of Cabinet.

Reason: So that changes recommended as a result of discussions at this meeting can be made.

(iii) delegate to the Director of CES in consultation with the Cabinet Member the approval of a Consultation Strategy and associated documents.

Reason: To ensure that the proposed methods of consultation are satisfactory to Members.

(iv) delegate to the Director of CES in consultation with the Cabinet Member the approval of supporting information and documentation to be published during public consultation.

Reason: To ensure that the proposed methods of consultation are satisfactory to Members.

#### **Contact Details**

Author:	Cabinet Member & Chief Officer Responsible for the report:						
Martin Grainger Head of Integrated Strategy City Development Team Tel: 551317	Councillor Dave Merrett, Cabinet Member for Transport, Planning and Sustainability Richard Wood Assistant Director of CES Tel: 551448						
	Report Approved	✓	Date	18/04/13			
Specialist Implications Officer(s)							
None							
Wards Affected: List wards or tick box to indicate all				All	$\checkmark$		

For further information please contact the author of the report

# **Background Papers:**

None

# Annexes:

- Annex A: Local Plan Preferred Options and Proposals Map
- Annex B: Summary of the Outcomes of Sustainability Appraisal / Strategic Environmental Impact Assessment – available online
- Annex C: Heritage Impact Appraisal available online
- Annex D: Community Impact Assessment available online

This page is intentionally left blank

City of York Council	Committee Minutes	
MEETING	LOCAL PLAN WORKING GROUP	
DATE	22 APRIL 2013	
PRESENT	COUNCILLORS MERRETT (CHAIR), BARNES, BARTON, D'AGORNE, HORTON, REID, RICHES AND SIMPSON-LAING	
IN ATTENDANCE	COUNCILLORS ALEXANDER, GUNNELL AND WARTERS	

### 12. DECLARATIONS OF INTEREST

Members were asked to declare any personal interests not included on the Register of Interests, any prejudicial interests or any disclosable pecuniary interests which they may have in respect of the business on the agenda.

Councillor D'Agorne declared a personal interest in agenda item 4 as an employee of York College, which was referred to in the document.

### 13. MINUTES

RESOLVED: That the minutes of the meting held on 7 February 2013 be approved and signed by the Chair as a correct record.

### 14. PUBLIC PARTICIPATION

It was reported that there was one registration to speak under the Council's Public Participation Scheme and that two Members had also requested to speak.

Mr Keogh, representing the York Chamber of Commerce, spoke in respect of agenda item 4 – City of York Local Plan. He stated that the drawing up of the draft Local Plan was welcomed as it provided an essential framework. He fully supported the housing targets to ensure that the housing needs of the city's workforce were catered for. It would also stimulate the building industry and lead to increased employment. The improvements to transportation were also welcomed. The main concerns related to the employment land provision. Mr Keogh expressed concern that the land that was proposed for this purpose may not be sufficient or be in the right location. Further representations about this matter would be made during the consultation process and York Chamber of Commerce would continue to work with the Council regarding these issues.

Councillor Warters spoke in respect of agenda item 4 – City of York Local Plan. He expressed concern at the cancellation of Local Plan Working Group meetings and stated that the Working Group had not been sufficiently involved in the drafting of the Local Plan. He queried the purpose of the Working Group and stated that there had not been cross-party input or debate.

Councillor Watt, as a member of the committee, expressed his concern that a press conference had been held on the draft Local Plan prior to the document being issued to members of the Local Plan Working Group. He stated that the plan was an attack on rural areas and expressed strong concerns about the impact that the Plan would have on Skelton. Councillor Watt then left the meeting.

Councillor Alexander spoke in respect of agenda item 4 – City of York Local Plan. He stated that many people of his generation had given up hope of home ownership. The lack of housing supply in the city was a cause of concern. He drew attention to the links between jobs and housing. Councillor Alexander stated that the Council was keen to develop brownfield sites, for example the development at Terry's, but there was insufficient brownfield sites to meet demand. He stated that the target that had been set would be difficult to achieve at first but that there was a moral obligation to provide more housing in the city.

### 15. CITY OF YORK LOCAL PLAN - PREFERRED OPTIONS

Members considered a report which presented the Local Plan Preferred Options and Proposals Map. A report on this issue was due to be considered in detail by Cabinet at a meeting on 30 April 2013. The Local Plan Working Group's recommendations would be presented to Cabinet to help inform any decisions taken.

The Chair stated that the Plan sought to accommodate business needs and provide a more substantial housing supply. The target of 1090 aimed to meeting existing and expected economic growth but whilst care had been taken in choosing sites it was also important to maintain York's setting. Allocations concentrated on larger sites would create new communities and would provide the necessary facilities and transport infrastructure.

Councillor Barton stated that he was very concerned that the documentation referred to Holme Hill. He stated that this was a farm and not an area of land. This had caused significant problems for the residents concerned. Officers were asked to look into this matter and consider an alternative approach.

Some concerns were expressed at the short timescale within which Members of the Working Group had been expected to study the documentation and at the fact that a press conference had been called prior to the agenda papers being published. Concerns were also expressed that some of the supporting documentation had been made available on-line only and was not easily accessible.

Members went through the documentation and raised the following issues:

# Figure 1 in the report

 Concerns were expressed that the map showed all sites considered for development potential but the documentation did not provide reasons as to why some of the sites had been ruled out. The rationale needed to be made public at the consultation stage.

### Section 1: Strategic Framework

• Para 1.7 - In respect of the "duty to co-operate" more information should be included as to the bodies that would be consulted, particularly in respect of cross boundary impacts.

# Section 2: Spatial Portrait

 Para 2.59 – the references to journey to work patterns do not place sufficient emphasis on the journeys of people who live in York but who work in another area. It would be useful if, during the consultation process, work could be carried out to ascertain the reasons for this and also why people choose to commute into York but not live here, do the reasons only relate to housing.

• Para 2.69 and 2.70 – need to be kept updated to reflect the changing situation.

# Section 5: Spatial Strategy

- Employment growth (page 44) greater clarity needed, for example as to how the expectation of employment had been arrived at, including the three options and a explanation of what is meant by a 'policy on' scenario.
- Page 45 it was noted that the figure of 47,500 people should read "55,000"
- Greater clarity required in respect of the four housing growth options.
- Officers responded to Members' questions regarding windfalls.
- Concerns were raised regarding the identified new settlement at "Holme Hill" and as to whether a settlement of this size would be sustainable. Members suggested that there would be a need to provide more detailed information on this issue as part of the consultation process.

# Section 6: York City Centre

• Page 65 – "residential" to be included in the list of development types that are acceptable in principle.

# Section 7: York Central

• Members noted that the proposals reflected the work that had been taking place and that it would provide a key opportunity for a new central business quarter.

### Section 9: Retail

 It was suggested that some of the work that had taken place on neighbourhood parades and local retailing should be included in the evidence base. Officers confirmed that work on neighbourhood parades has been undertaken and will be available at consultation.

# Section 10: Housing Growth and Distribution

- Better cross referencing with Section 5 'Spatial Strategy' was suggested. It was noted that there were four options for housing growth in this section and that there needed to be consistency within the documentation.
- It was suggested that reference be made as to how scenarios such as boom and bust would be accommodated.
- Table 10.1 H6 amend wording "land to rear of Wilberforce Home"

# Section 11: Aiding Choice in the Housing Market

- Officers gave an update on how it was intended to amend ACHM3 to provide greater clarity.
- The correction needed to the key denoting areas of search for Gypsy and Traveller sites and Showpeople Yard on the proposals map was noted.
- It was agreed that a link be provided to demonstrate the Council's legal duties in respect of gypsies and travellers.
- Information to be included clarifying the difference between a pitch and a plot.
- Consideration to be given as to whether more information could be included on house prices/wages and medium and mean wage comparisons as part of the contextual information regarding the range of housing choice.
- Officers to ascertain if information is available regarding any correlation between shared housing and a shortage of new homes.

# Section 12: Affordable Housing

Page 135 (alternatives) – no reference to minor developments.

# Section 14: Education, Skills and Training

• Accuracy of the statement "the number of residents leaving the area for Further Education studies has significantly reduced from 125 to 34 over the last four years" to be checked.

# Section 15: Universities

- Consideration to be given as to whether there was scope to increase the figure of 3,586 bed spaces at Heslington West.
- Policy U5 Light pollution should be a consideration in the development of York St. John University sport pitch allocations where flood lighting is proposed.

# Section 17: Green infrastructure

- It was noted that Greater clarity was needed on the Proposals Map re areas which had dual designation as open space and green belt.
- Page 188 further consideration should be given to the reference "require only major development ....."

# Section 18: Green Belt

- For greater clarity all sites in Policy GB5 should be indentified on the proposals map as major developed sites in the green belt.
- Include reference to the fact that renewable energy in the green belt would be considered appropriate.
- Consideration to be given to the situation in respect of the latest legislation for telecommunication masts and amend plan if relevant.

# Section 19: Flood Risk Management

 Councillor Barton drew attention to a map indicating the flood risks in the area referred to in the document as "Holme Hill". Officers confirmed that they were aware of the information and fully discussed the issue with Flood Risk and Drainage Management Colleagues, also that the approach they were advocating fitted with the NPPF. In addition Officers would consult with the Environment Agency and Internal Drainage Boards.

# Section 20: Climate Change

- Consideration to be given to the title of the section, one suggestion was that it focuses on renewable energy and sustainable design and construction
- Purpose of Figure 20.1 is unclear

- Paragraph 20.6 to be made more accessible.
- Cross-referencing to be included, as this section was focussed on design and did not make reference to other issues such as transportation.

## Section 21: Environmental Quality

- Page 227 correction to figure reference required.
- Page 231 further consideration to be given to the wording in respect of light pollution etc.

# Section 22: Waste and Minerals

• There is no mention of "fracking". It should be considered whether it is appropriate to do so.

# Section 23: Transport

- Need to cross reference air quality to this section.
- Paragraph 23.9 need to clarify that this is two-way
- Page 251 point iv needs greater clarity
- Greater clarity needed in definitions such as frequency of service and the distinctions between the expected services to suburban areas compared to rural villages.
- Page 260 location of pedestrian/cycle bridge referred to in (iii) to be checked.
- Page 265 protection for residential areas consideration to be given to the impact on areas such as Monks Cross.

# Section 25: Infrastructure and Developer Contributions

• Discussion took place regarding the Community Infrastructure Levy (CIL) and Section 106 monies.

# General Issues:

 It was noted that reference had been made to some of the major sites being of sufficient size to require the provision of a primary school although detailed information had not been provided. Members suggested that the situation in respect of secondary school provision would also need to be considered. Officers confirmed that such issues would need to be given more detailed consideration as the submission developed.  Clarification was sought as to how the development control policies would link to the Local Plan. Officers stated that the document would replace the previous Local Plan but would need to be supplemented by planning documents which interpreted aspects of the policy.

RESOLVED:

- D: (i) That, taking into account the points listed above, it be recommended to Cabinet that the document attached as Annex A to the report, subject to the specific amendments to policies agreed at the meeting and further work being done by officers to address the key issues raised at the meeting, along with supporting information, be approved for public consultation.
  - (ii) That it be recommended to Cabinet that the making of any incidental changes to the draft document that are necessary as a result of their recommendations be delegated to the Director of City and Environmental Services, in consultation with the Cabinet Member.
  - (iii) That it be recommended to Cabinet that the approval of a Consultation Strategy and associated documents be delegated to the Director of City and Environmental Services in consultation with the Cabinet Member.
  - (iv) That it be recommended to Cabinet that the approval of supporting information and documentation to be published during public consultation be delegated to the Director of City and Environmental Services in consultation with the Cabinet Member.
- REASONS: (i) So that an NPPF compliant Local Plan can be progressed.

- (ii) So that changes recommended as a result of discussions at the Cabinet meeting can be made.
- (iii) To ensure that the proposed methods of consultation are satisfactory to Members.
- (iv) To ensure that the proposed methods of consultation are satisfactory to Members.

Cllr Merrett, Chair [The meeting started at 5.00 pm and finished at 7.30 pm]. Annex 1: Direct Policy or Proposals Changes Arising from the Minutes.

### Section 5: Spatial Strategy New Settlement

### Policy Issues

Concerns were raised that the new settlement, site ST15, was referred to as 'Holme Hill'. Members pointed out that Holme Hill is not an area of land, but specifically related to land within or adjacent to a farm and that the new proposal should not be directly linked to the farm.

### Policy Amendments

Officers are currently exploring alternative names with Halifax estates, who submitted the land area and with ward members. It is requested that responsibility is delegated to the elected Member to approve any name changes prior to consultation.

# Section 6: York City Centre

### **Policy Issues**

Policy YCC1: York City Centre should include "dwelling houses (C3)" as an acceptable type of development in the City Centre.

### **Policy Amendments**

Amend policy as follows:

# Policy YCC1: York City Centre

York City Centre is the economic, social and cultural heart of York. It is vital to the character and future economic success of the wider city. Its special qualities and distinctiveness will be conserved whilst helping to achieve economic and social aspirations of the Plan. The streets, places and spaces of the City Centre will be revitalised and key commercial developments will be delivered.

York City Centre is identified as a strategic location for a range of employment uses and fundamental to delivering the plans economic vision. During the Plan period it will be the principal location in the City of York area for the delivery of economic growth in the tourism, leisure and cultural sectors. It will account for the majority of the employment growth identified in these sectors.

Within the City Centre, as defined on the Proposals Map, the following development types are acceptable in principle:

- Office (Use Class B1a);
- <u>Dwelling houses (C3)</u>
- Retail (A1);
- Arts, entertainment and recreation (D1);
- Leisure(D2);
- Hotels (C1);
- Finance and professional services (A2); and
- Food and Drink (A3/A4/A5).

As shown on the Proposals Map, the following City Centre sites have been allocated:

- E1 Hungate (12,000 sq. m office (B1a)
- ST20 Castle Piccadilly (up to 25,000 sq. m net retail (A1));

Proposals that promote accessibility and movement are encouraged, particularly those that prioritise pedestrian and cycle movement and improve linkages between key places such as the railway station, York Central and the National Railway Museum, the Minster, Castle Piccadilly, Hungate and the universities.

The following principles will be taken into account when considering City Centre development proposals:

- i. conserve and enhance the existing historic character of York City Centre whilst encouraging contemporary high quality developments that add to the sense of place and create a prestigious and desirable location for thriving businesses;
- ii. enhance the quality of the City Centre as a place and rediscover the outstanding heritage of the city with reanimated and revitalised streets, places and spaces and with improved settings to showcase important assets such as the Minster and Clifford's Tower;
- enhance the gateway streets leading into the City Centre to give a better sense of arrival, including the entrance and gateways to the footstreets, to improve pedestrian and cycle routes and to encourage visitors to explore further. Streets include Gillygate, Goodramgate, Peasholme Green and Stonebow, Walmgate and Fossgate, Piccadilly, Micklegate and Bootham;
- iv. design streets around place and quality, not vehicle movement, creating civilised streets that make the City Centre easy, enjoyable and safe to move around;
- v. create a strong evening economy by diversifying the current functions of the City Centre to provide more for families and older people and encouraging activities to stay open later in the evening;
- vi. add to the City Centre's retail offer and retain and strengthen independent shops;
- vii. enhance the River Ouse and River Foss and their frontages, turning them into attractive, vibrant and bustling environments with improved access to the riverside and linkages to other parts of the City Centre;
- viii. positively promote and integrate the presence, roles and contributions of the University of York and York St John University in the City Centre;

- ix. deliver sustainable homes that provide quality, affordability and choice for all ages, including a good mix of accommodation;
- provide community and recreational facilities to encourage healthy, active lifestyles including the provision of green amenity spaces in the City Centre to help to combat the effects of higher temperatures, air pollutants, flooding and climate change; and
- xi. support the reduction of through traffic, improving the public transport offer and the delivery of a bus interchange at York Railway Station.

# Section 10: Housing Growth and Distribution

### Policy Issues

1. Table 10.1 – the name of site H6 "Land RO Wilberforce Home, Tadcaster Road" does not reflect that Wilberforce home has been demolished.

### **Policy Amendments**

1. Table 10.1 – the name of site H6 will be amended as "Land formally Wilberforce Home".

# Section 11: Aiding Choice in the Housing Market

### **Policy Issues**

it is not considered clear that Policy ACHM3 refers to provision of sites within broader areas of search, as shown on the Proposals Map.

### **Policy Amendments**

Amend Policy ACHM3 as follows:

# Policy ACHM3: Gypsy, Traveller and Showpeople Allocations

### **Gypsy and Travellers**

i. 5 Year Supply

The Local Plan will make provision for 59 pitches for Gypsy and Travellers in the City of York between 2014/15 and 2018/19. Land within The following areas of search sites, as shown on the proposals map, will be are allocated for permanent Gypsy and Traveller Sites:

• Land at Outgang Lane, Osbaldwick pitches

6

• Chowdene Campsite, Malton Road (inc. Land off New Lane) 20 pitches

Land at Common lane and Hassacarr Lane, Dunnington
 15
 pitches

Total = 41 pitches

Further sites will be allocated to accommodate 18 additional pitches to ensure a 5 year supply once land has been identified as suitable for the development of gypsy and traveller pitches.

ii. Years 6-10

Sites and/or broad locations will be identified for 4 pitches for Gypsy and Travellers in the City of York between 2019/20 and 2024/25 by identifying housing land suitable for future gypsy and traveller sites through consultation.

### Showpeople

iii. 10 year supply

The Local Plan will make provision for 21 plots for Showpeople in the City of York between 2014/15 and 2024/25. Land within The following areas of search sites, as shown on the proposals map, will be are allocated for permanent Showpeople yards:

The Stables, Elvington Wetherby Road, Knapton	1 plot 20 plots Total = 21 plots
	1000 - 21 91003

### **Proposals Map Issues**

The symbols denoting areas of search for Gypsy and Traveller and Showpeople are the wrong way round on the Proposals Map Key.

### Proposals Map Amendments

The proposals map will be amended according.

# Section 15: Universities

### **Policy Issues**

Policies U1 and U2 seem to be contradictory in terms of bed space contributions. Consideration should given as to whether there is scope to increase the figure of 3,586 bed spaces at Heslington west.

### Policy Amendments

Amend Policy U2 as follows:

# Policy U2: Heslington West

To maintain the character of the University of York Heslington West campus, proposals for extension and redevelopment of existing buildings

and the construction of new buildings will be allowed within the following parameters:

- the developed footprint (buildings and car parking only) shall not exceed 20% of the total site area, unless for an agreed temporary period during the implementation of proposals;
- the heights of buildings shall be appropriate to their surroundings and not exceed the height of any adjacent mature tree canopies unless a greater height can be justified in relation to a proposed iconic or landmark building;
- the landscape is conserved and enhanced;
- general car parking (excluding accessible parking spaces) shall not exceed 1,520 spaces and managed in accordance with the agreed parking strategy;
- the provision of an adequate internal cycle and non car based transport network; and
- the level of student housing capacity is retained at <u>no less than</u> 3,586 bed spaces.

# Section 17: Green Infrastructure

### **Proposal Map Issues**

Where sites have dual designations it is not considered to be clear from the Proposals Map that this is the case. For example, Green Belt and Open Space designations.

### **Proposal Map Amendments**

Proposal Maps will be amended accordingly.

# Section 18: Green Belt

### Policy Issues

Renewable energy is shown on the proposals map in the Green Belt but not as an appropriate use in Policy GB1.

### **Policy Amendments**

Amend Policy GB1 as follows:

# Policy GB1: Development in the Green Belt

Within the Green Belt, planning permission for development will only be granted where:

a) the scale, location and design of such development would not detract from the

open character of the Green Belt;

- b) it would not conflict with the purposes of including land within the Green Belt; and
- c) it would not prejudice the setting and special character of the main urban area of the City of York and historic villages, particularly as seen from transport corridors and elevated locations.

AND it is for one of the following purposes:

- agriculture and forestry; or
- appropriate facilities for outdoor sport and outdoor recreation; or
- cemeteries; or
- limited infilling in existing settlements; or
- limited extension, alteration or replacement of existing buildings; or
- limited affordable housing for proven local needs; or
- limited infilling or redevelopment of existing developed sites; or
- minerals extraction, provided high environmental standards are attainable; or
- essential engineering operations including waste disposal; or
- local transport infrastructure including highways work and park and ride facilities; or
- the reuse of buildings;
- development brought forward under a Community Right to Build Order; or
- Renewable energy schemes, where it can be proved that the location is necessary for technical reasons and wider environmental benefits can be demonstrated.

All other forms of development within the Green Belt are considered inappropriate. Very special circumstances will be required to justify instances where this presumption against development should not apply.

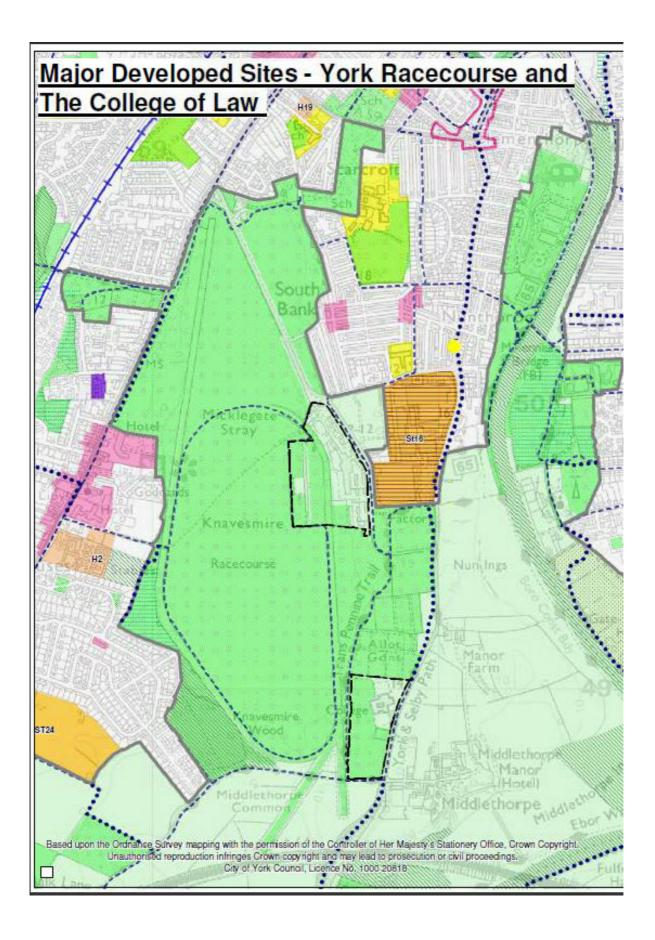
### **Proposal Map Issues**

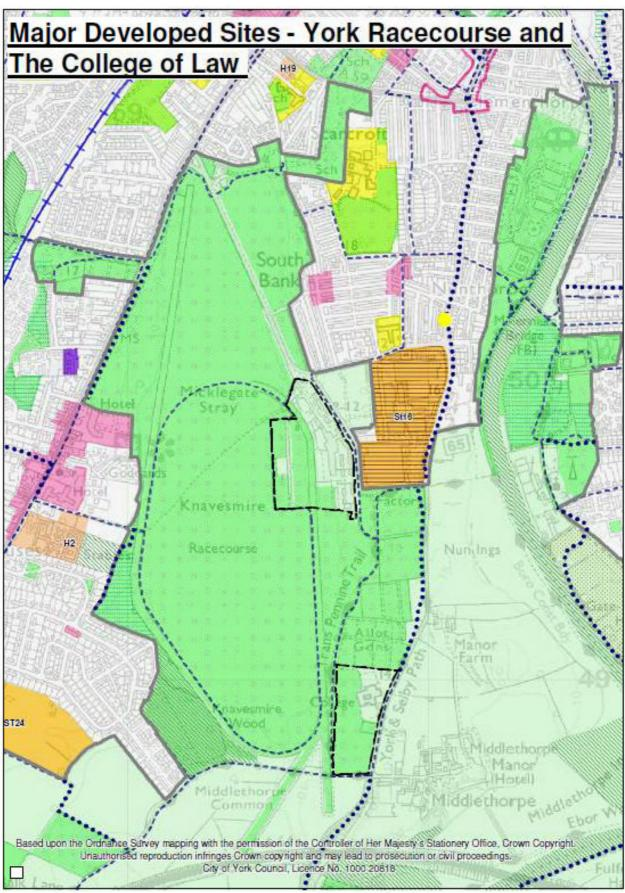
Only those Major Developed Sites in the Green Belt with associated land have been shown on the Proposals Map. However, for consistency we would like to show all Major Developed Sites in the Green Belt, in accordance with Policy GB5, including those sites that just include buildings.

### **Proposals Map Amendments**

For consistency, in accordance with Policy GB5, the following sites have been added to the Proposal Map as Major Developed Sites in the Greenbelt and are shown overleaf

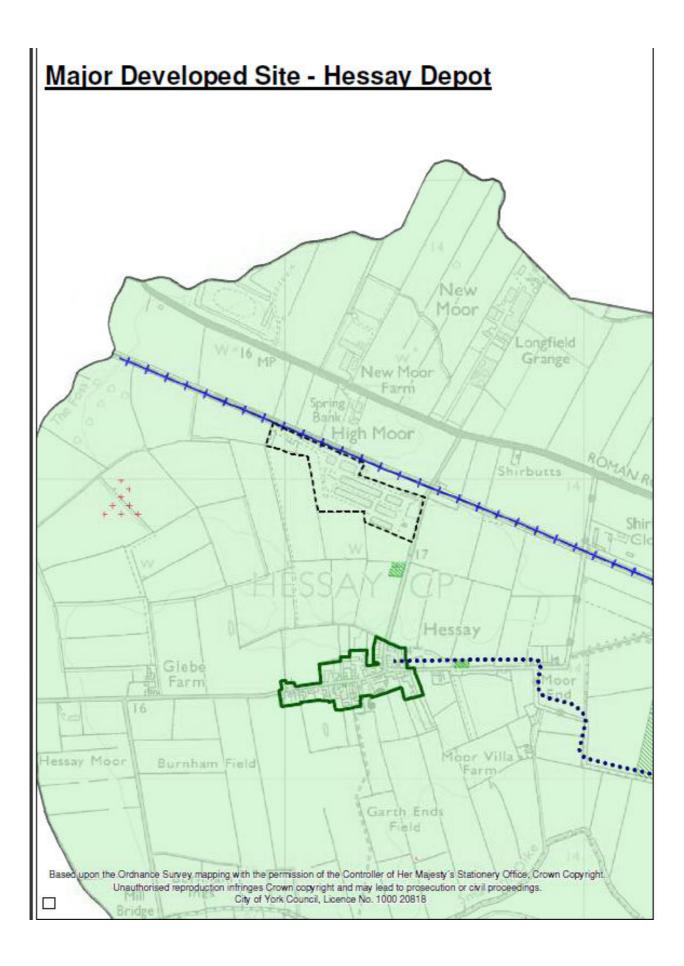
- York Race Course
- College of Law
- Hessay Depot
- Stockton Hall Hospital
- The Retreat

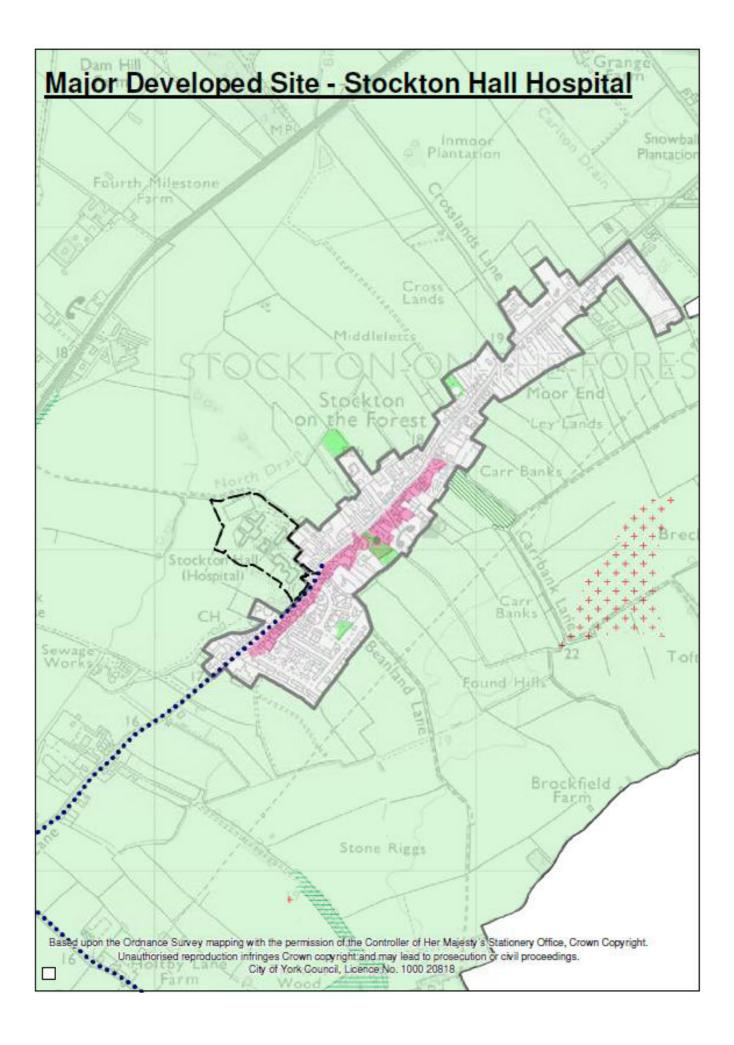


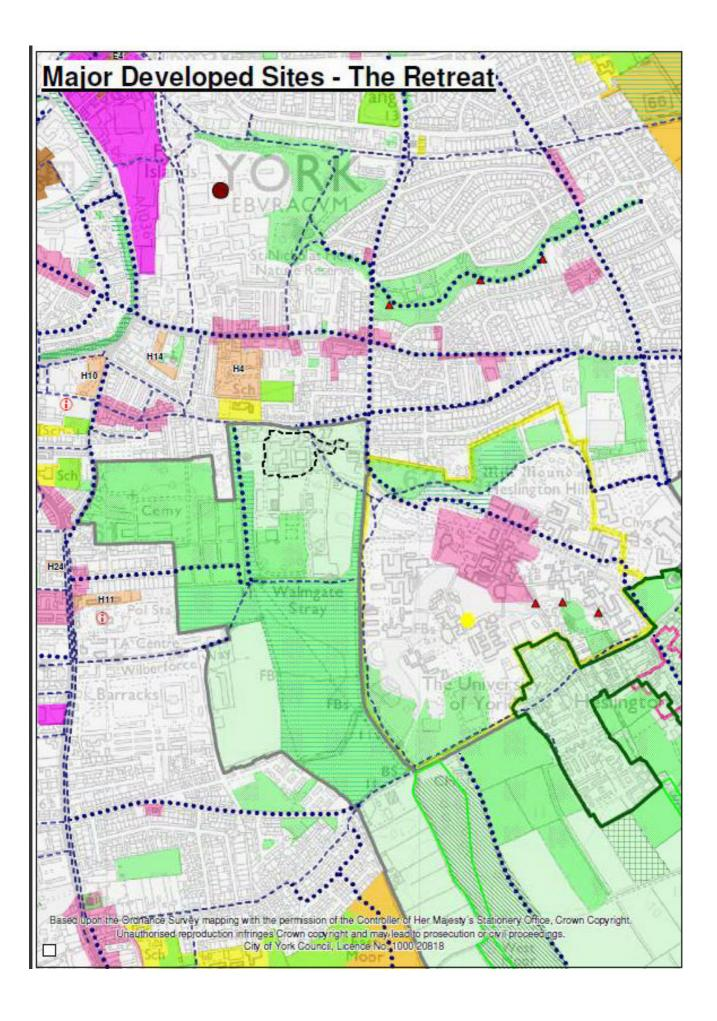


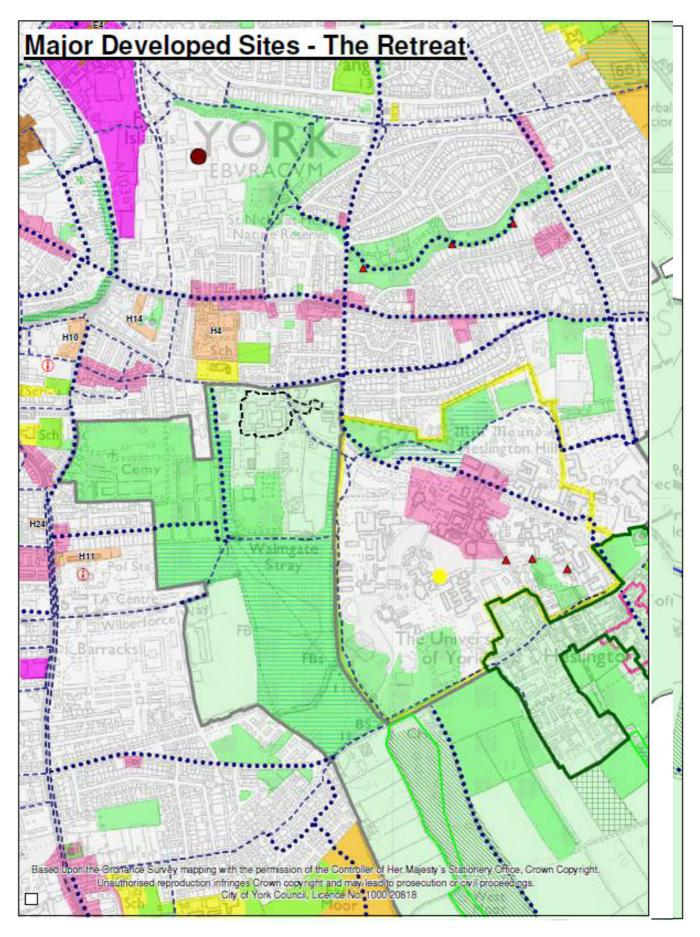
N.B. York Racecourse and The College of Law are shown together

due to their close proximity









Section 20: Climate Change

### Policy Issue

Consideration to be given to the title of the section, it was suggested that it focuses on renewable energy and sustainable design and construction.

### **Policy Amendment**

No Policy Amendments. Following discussions with colleagues in the Design, Conservation and Sustainable Development team it is considered that the section supports the issue of Climate Change and the principles set out by the NPPF on this topic. The NPPF clearly states that Local Plans should adopt proactive strategies to mitigate against and adapt to Climate Change. However, it was decided to ensure cross references are made to the policy areas with Climate Change implications beyond this section.

# Section 21: Environmental Quality

### Policy Issues

Further consideration should be given to Policy EQ2 in respect to Light Pollution. It was also considered that Policy EQ2 is too broad-brush and more detail is needed.

### **Policy Amendments**

No Policy amendments. Policy EQ2 and its supporting text was written in consultation with colleagues in the Environmental Protection unit. Following further discussion with colleagues in the Environmental Protection Unit it is still considered that Policy EQ2 and its supporting text satisfactorily highlights the key environmental quality issues and how we will deal with them, in particular paragraph 21.9 details existing national guidance for pollution control and references made to locally specific guidance being provided in a forthcoming SPD.

### **Policy Issues**

- 1. Policy T1 criterion iv) needs to be clearer with regard to off site cycle parking.
- 2. Greater clarity is needed in Policy T1 with regard to the definitions such as frequency of services and the distinctions between the expected services to suburban areas compared to rural villages.
- 3. The location of new pedestrian and cycle bridge across the River Ouse between Lendal Bridge and Scarborough Bridge in Policy T5 was questioned.

4. Consideration should be given to missing residential areas in Policy T10: Protection for Residential Areas, such as Monks Cross.

## Section 23: Transport

### **Policy Amendments**

- 1. Amend Policy T1 criterion iv) as set out below.
- 2. Policy T1 is supported by text which recognises that the frequency of service can fluctuate in areas which is considered to provide sufficient justification of this. No further amendments to Policy T1.
- 3. The location of a new pedestrian and cycle bridge between Lendal bridge and Scarborough bridge is proposed in three documents, York Central Planning Brief (March 2004), York Central Transport Study, Executive Report (January 2006) and the York Northwest Transport Masterplan (February 2012) which confirm that Lendal bridge and Scarborough bridge are the correct locations. As such there is no requirement for Policy T5 to be amended.
- 4. Policy T10 is amended as set out below by removing the examples of the locations. There will also be detail added to the supporting text which explains how the policy will be enforced.

# Policy T1: Location and Layout of Development

New development (including the provision of new pedestrian and cycle routes) will only be permitted where:

- i. It is in a location and has an internal layout that gives priority to the needs of pedestrians, cyclists and users of public transport, or through obligations, conditions and other provision, can give such priority. In particular the development should provide safe, convenient, direct and appropriately signed (and where feasible, overlooked) access to new or existing strategic or local transport services and routes, or local facilities including:
  - a. high quality and frequent accessible public transport services;
  - b. pedestrian routes;
  - c. cycle routes, including cycle routes on the local highway network;
  - d. the Public Rights of Way (PRoW) network, and
  - e. accessible local services and facilities.
- ii. It is in a location that is well served by accessible high quality public transport, or through obligations, conditions and other means, can provide accessible high quality public transport.
- iii. It is within reasonable distance of an existing or proposed cycle route.
- iv. It provides appropriate, well designed, convenient, safe and secure parking for vehicles and cycles. Cycle parking should also be covered

or otherwise weather-protected and secure. Where the provision of all such facilities within the development is not practicable the Council shall seek commuted payments for off-site facilities within practical walking distance elsewhere. This is particularly relevant to city centre locations where the availability of space for on-site cycle parking is likely to be limited.

- v. It is in a location and has an internal layout that gives high quality access for people with mobility impairments enabling a similar or better level of access to travel which existed before the development commenced.
- vi. Existing public rights of way (PRoW) are retained (and enhanced where required) in the development, fully integrated within any required landscaping condition, or diverted/extinguished, provided the Council is satisfied that it is necessary to divert/extinguish the PRoW in order to enable development to be carried out. Any retained (and enhanced) or diverted PRoW shall provide at least an equivalent level of convenience, safety and amenity to the existing PRoW. An extinguishment will only be considered where a diversion is deemed not feasible.
- vii. It retains (and enhances where required) existing strategic or local cycle and pedestrian links, that are not shown on any of the authority's highway records (List of Streets maintainable at the public expense/Definitive Map and Statement of Public Rights of Way) within the development, and ensure that they are fully integrated within any required landscaping condition, or are otherwise provided to at least an equivalent level of convenience, safety and amenity within the development.
- viii. It has direct access to the adopted highway network or, through obligations, conditions and other means, will have such direct access provided.

For public transport to be classed as 'accessible' it should meet the following criteria:

- 1. In city centre/urban locations and major employment, retail, leisure destinations:
  - i. 400m maximum safe walking distance to bus stop on frequent bus route(s) (every 15 mins. or more frequent).
  - ii. A railway station within a 10 minute walk time (nominally 800m).
  - iii. A railway station within a 15 minute cycle time (nominally 1.5km)
- 2. In sub-urban locations and villages:
  - i. 400m maximum safe walking distance to bus stop on other bus route(s) operating at least every hour.
  - iii A railway station within a 15 minute cycle time (nominally 1.5km.

These criteria apply to all parts of the development.

For public transport to be classed as 'high quality' the following criteria shall be met:

1. vehicles shall, as a minimum, meet Euro IV emission standards

- 2. bus stops shall have:
  - a. Bus stop pole and flag showing service number(s).
  - b. visibility impaired readable timetable, illumined at night time.
  - c. shelter (with seating)
  - d. proprietary bus-boarding kerbs
  - e. passenger transport information screen (real-time display)

For the distance to an existing or proposed cycle route to be classed as 'reasonable' the following criteria shall apply:

- 1. In city centre/urban locations, be up to 50m
- 2. In other locations, be within or partly within 530m

For local services and facilities to be classified as 'accessible' they should be within a 5 minute safe walk time (nominally 400m). This criterion applies to all parts of the development.

In applying this policy it is recognised that in some circumstances developments will not be able to achieve these criteria (for example, in heart of foot streets area), so they can, subject to sufficient justification of effective accessibility (including taxis) being submitted by a developer, be relaxed. Also some developments may be of a sufficient size to warrant a higher degree of accessibility than would otherwise be required for its location.

# Policy T10: Protection for Residential Areas

The Plan will, where there is a strong case and local agreement, support proposals that restrict vehicular access, except for emergency vehicles, local buses, taxis, private hire vehicles and traffic with an origin or destination in the residential area. Restrictions apply to enhance the streetscape, general environment and safety of residential areas that would otherwise suffer loss of amenity due to increases in traffic arising from development near to the residential areas affected. In particular such measures will be supported in the following locations:

a) Acomb / Holgate / Westfield areas bounded by the A59, the B1224 and Beckfield Lane (subject to trip generation and transport assessment outcomes from York Northwest).

This page is intentionally left blank